ENGINEER: CARMEN E. RAMOS, P.E., SCHAUMBURG, IL

 \bigcirc

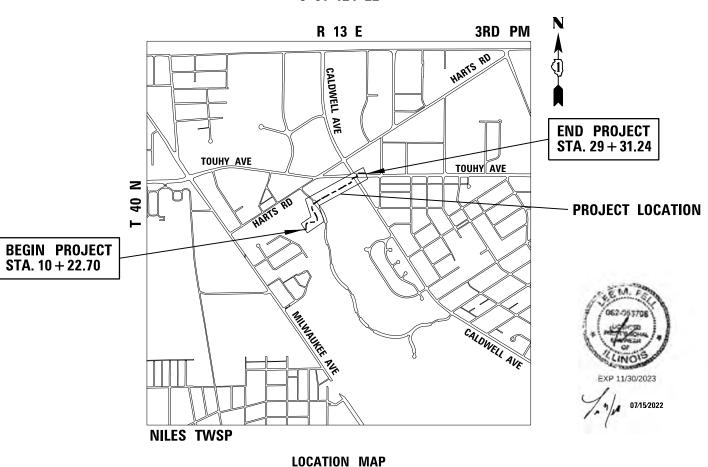
STATE OF ILLINOIS

DEPARTMENT OF TRANSPORTATION

PROPOSED HIGHWAY PLANS

FAP ROUTE 0375 (TOUHY AVENUE)
NEW MULTI-USE PATH
SECTION 19-00135-00-BT
PROJECT 0G34(073)
VILLAGE OF NILES
COOK COUNTY

C-91-124-22




NOT TO SCALE

GROSS LENGTH = 2055.00 FT. = 0.389 MILE

NET LENGTH = 2055.00 FT. = 0.389 MILE



19-00135-00-BT



PRINTED BY THE AUTHORITY OF THE STATE OF ILLINOIS

DESIGN DESIGNATION:

TOUHY AVENUE (OTHER PRINCIPAL ARTERIAL)

FOR INDEX OF SHEETS, SEE SHEET NO. 2

2018 AADT = 30,400

DESIGN SPEED = 40 MPH


POSTED SPEED = 35 MPH

CALDWELL AVENUE (OTHER PRINCIPAL ARTERIAL)

2018 AADT = 16,700

DESIGN SPEED = 40 MPH

POSTED SPEED = 40 MPH



FULL SIZE PLANS HAVE BEEN PREPARED USING STANDARD ENGINEERING SCALES. REDUCED SIZED PLANS WILL NOT CONFORM TO STANDARD SCALES. IN MAKING MEASUREMENTS ON REDUCED PLANS, THE ABOVE SCALES MAY BE USED.

J.U.L.I.I

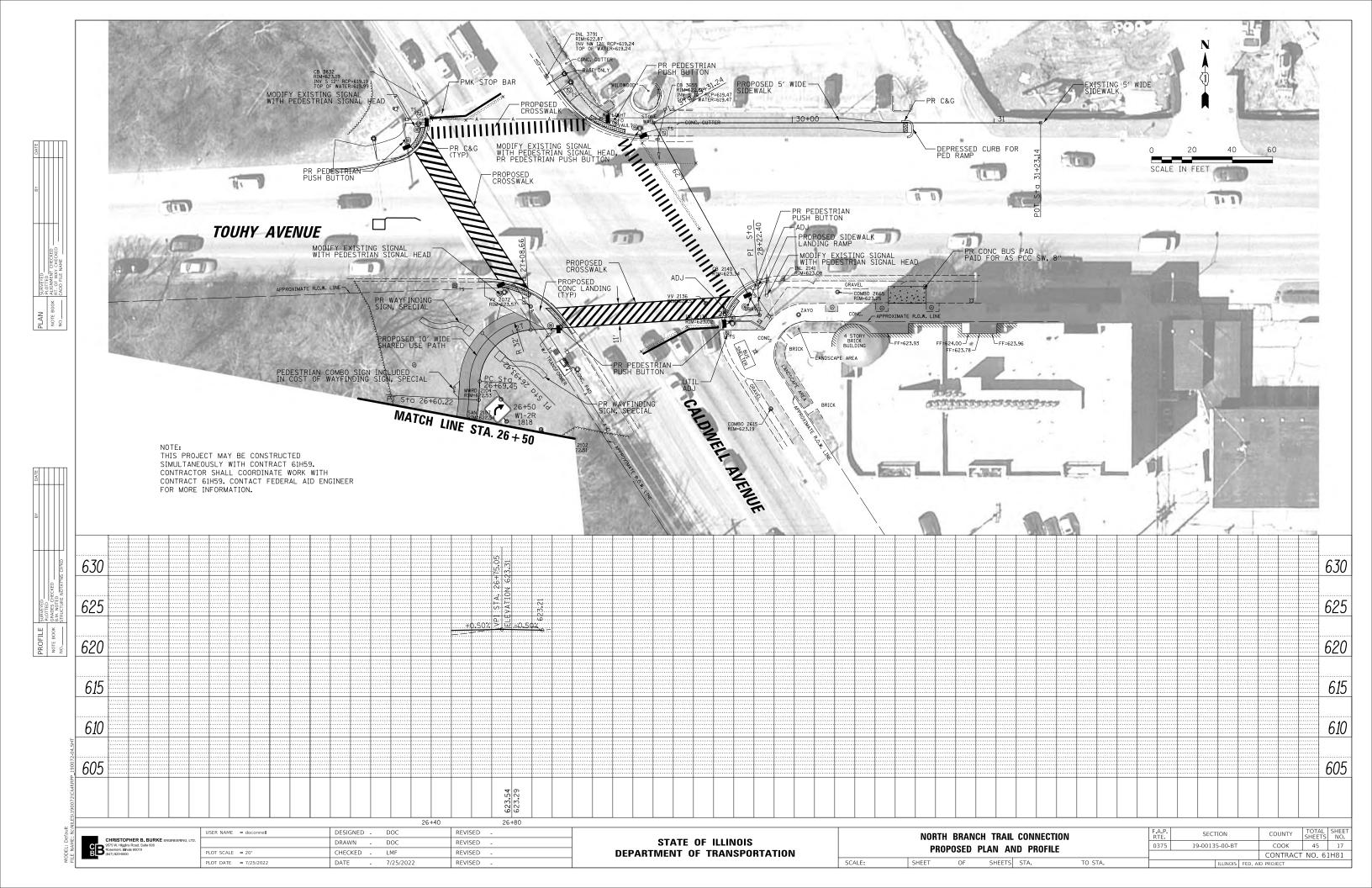
JOINT UTILITY LOCATION INFORMATION FOR EXCAVATION 1-800-892-0123

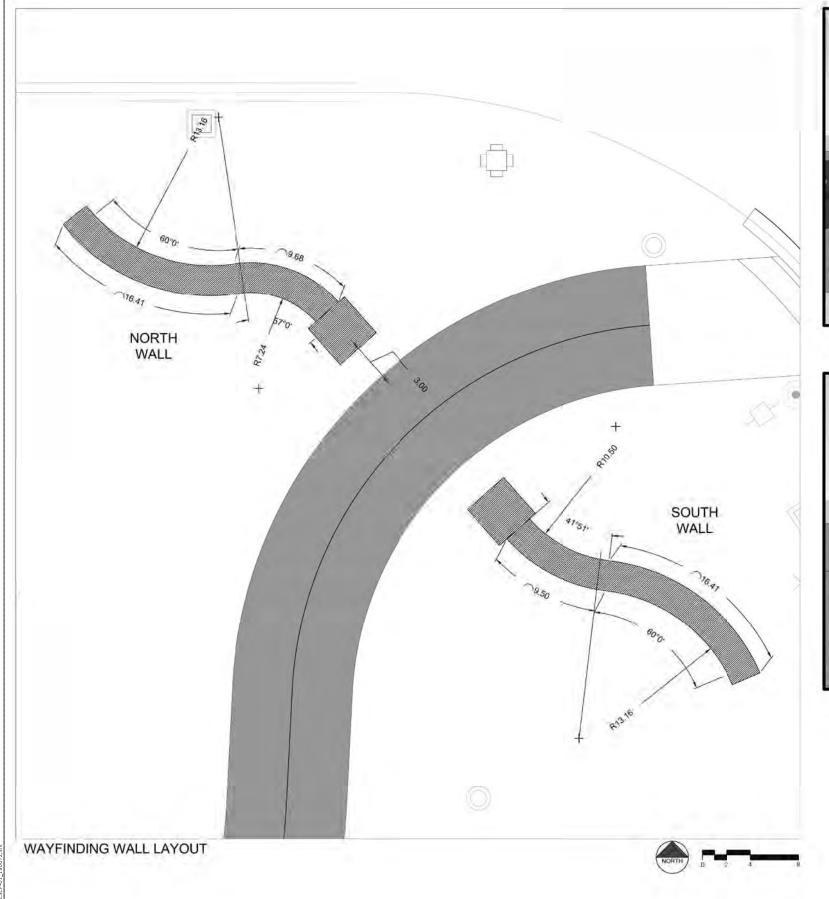
PROJECT MANAGER: LEE M. FELL, PE (847) 823-0500



CONTRACT NO. 61H81










NORTH WALL



SOUTH WALL

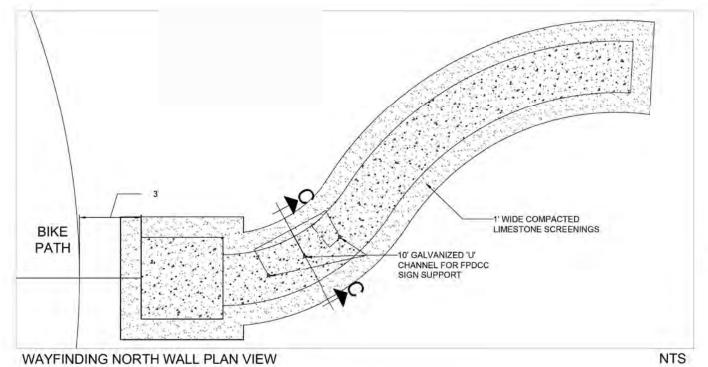
SCALE:

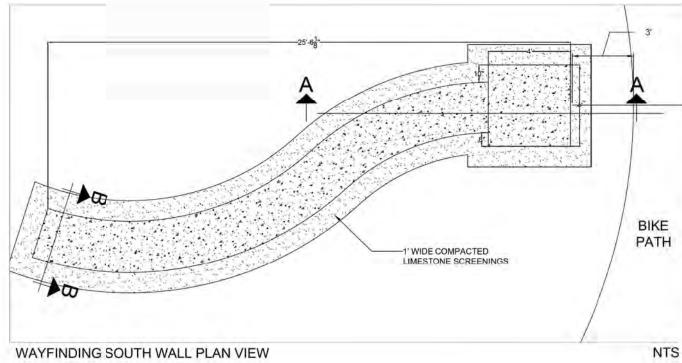
| CHRISTOPHER B. BURKE ENGINEERING, LTD. 9575 W. Higgins Road, Suite 600 | |
|--|---|
| Rosemont, Illinois 60018 (847) 823-0500 | |
| | Γ |

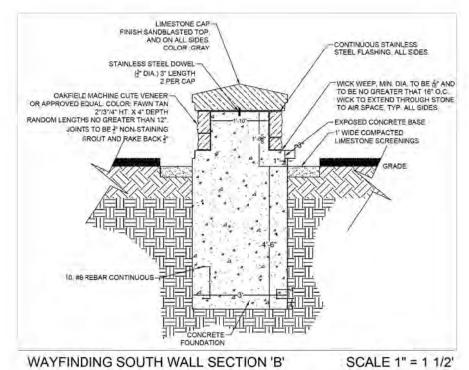
| П | USER NAME = doconnell | DESIGNED - | DOC | REVISED - | |
|----|-----------------------|------------|-----------|-----------|--|
| D. | | DRAWN - | DOC | REVISED - | |
| | PLOT SCALE = 1' | CHECKED - | LMF | REVISED - | |
| | PLOT DATE = 7/25/2022 | DATE - | 7/25/2022 | REVISED - | |

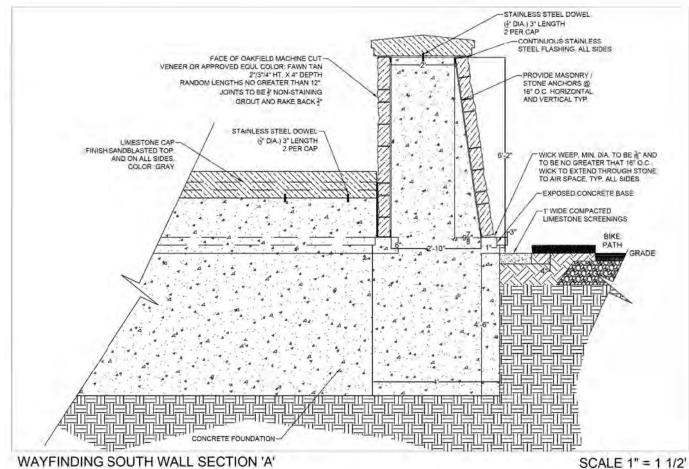
| | NORTH BRANCH TRAIL CONNECTION PROPOSED WAYFINDING DETAILS | | | | | | | | | |
|--|---|----|--------|------|---------|--|--|--|--|--|
| | | | | | | | | | | |
| | PROPOSED WATHINDING DETAILS | | | | | | | | | |
| | SHEET | OF | SHEETS | STA. | TO STA. | | | | | |

| F.A.P. RTE | SECTION | COUNTY | TOTAL SHEETS | SHEET NO. | |
|---------------|----------------|--------|-----------------|--------------|------|
| 0375 | 19-00135-00-BT | | соок | 45 | 35 |
| | | | CONTRACT | NO. 6 | 1H81 |
| | ILLINOIS | FED A | ID PROJECT | | |










CHRISTOPHER B. BURKE ENGINEERING 9878 W. Higgins Road, Sulte 600 Rosemont, Illinois 60018 (647) 823-6500

| | USER NAME = doconnell | DESIGNED - | DOC | REVISED | |
|----|-----------------------|------------|-----------|---------|--|
| D. | | DRAWN - | DOC | REVISED | |
| | PLOT SCALE = 1' | CHECKED - | LMF | REVISED | |
| | PLOT DATE = 7/25/2022 | DATE - | 7/25/2022 | REVISED | |

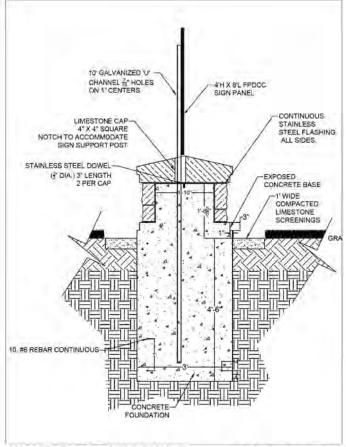
STATE OF ILLINOIS
DEPARTMENT OF TRANSPORTATION

| NORTH BRANCH TRAIL CONNECTION | | | | F.A.P. RTE | SECT | ION | | COUNTY | TOTAL SHEETS | SHEET NO. | |
|-------------------------------|-----------------------------|--------|------|---------------|------|---------|----------|---------|-----------------|--------------|------|
| PROP | PROPOSED WAYFINDING DETAILS | | | | 0375 | 19-0013 | 5-00-BT | | соок | 45 | 36 |
| THOI OSED WATTINDING DETAILS | | | | | | | | | CONTRAC | T NO. 6: | lH81 |
| HEET | OF | SHEETS | STA. | TO STA. | | | ILLINOIS | FED. Al | D PROJECT | | |



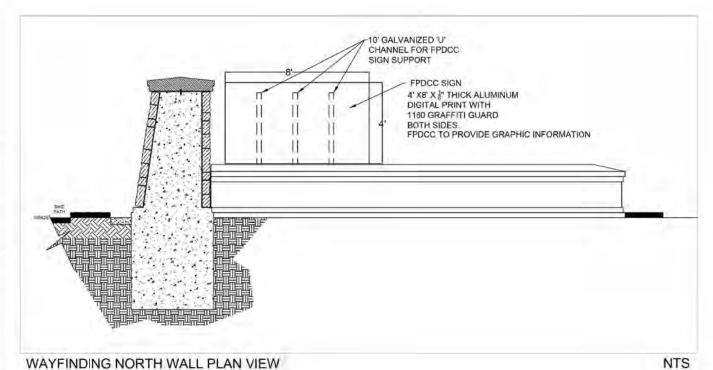
SOUTH COLUMN 'NILES' SIGN

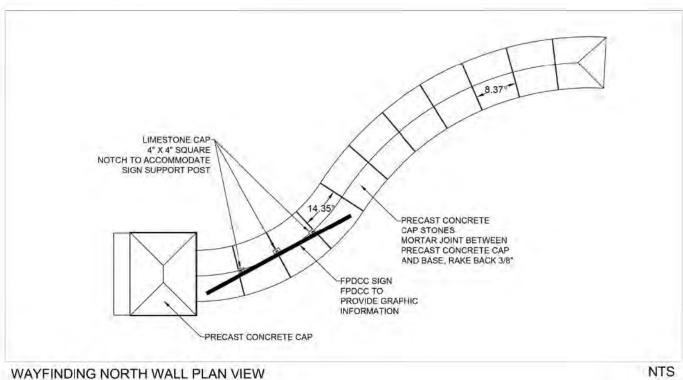




WAYFINDING NORTH WALL SECTION 'C'

SCALE 1" = 1 1/2'



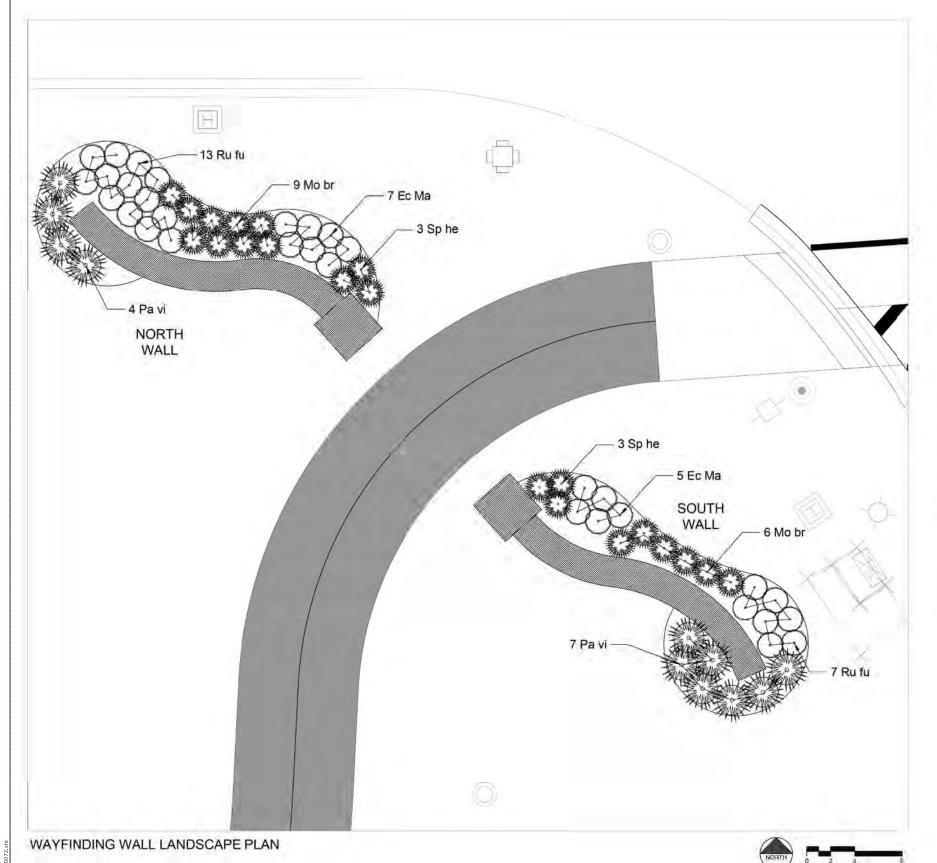


SCALE:

USER NAME = doconnell DESIGNED -DOC REVISED DRAWN DOC REVISED CHECKED -REVISED PLOT DATE = 7/25/2022 DATE 7/25/2022 REVISED

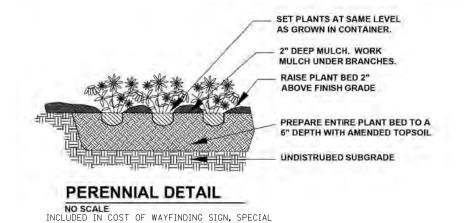
STATE OF ILLINOIS **DEPARTMENT OF TRANSPORTATION**

SECTION NORTH BRANCH TRAIL CONNECTION 0375 19-00135-00-BT COOK 45 37 PROPOSED WAYFINDING DETAILS CONTRACT NO. 61H81 SHEETS STA. TO STA.



PLANT LIST

| Item | Sym. | Botanical Name | Common Name | Qty. | Size | Cond. |
|----------|-------|-----------------------------------|--------------------------|------|------|-------|
| | | Perennials and Grasses | | | | |
| K0012990 | Ec Ma | Echinacea Magnus | Magnus Purple Coneflower | 12 | #1 | Cont. |
| K0012990 | Mo br | Monarda bradburiana | Eastern Beebalm | 15 | #1 | Cont. |
| K0012990 | Pa vi | Panicum virgatum 'Rotstrahlbusch' | Red Switch Grass | 11 | #1 | Cont. |
| K0012990 | Ru fu | Rudbeckia fulgida 'Goldstrum' | Blackeyed Susan | 20 | #1 | Cont. |
| K0012990 | Sp he | Sporobolus heterolepis | Prairie Dropseed | 6 | #1 | Cont. |



GENERAL CONSTRUCTION NOTES:

- ALL ALTERATIONS MUST BE APPROVED BY THE LANDSCAPE ARCHITECT.
 CONTRACTORS MUST VERIFY ALL QUANTITIES AND OBTAIN ALL PROPER PERMITS AND LICENSES FROM THE PROPER AUTHORITIES.
 ALL LANDSCAPE IMPROVEMENTS SHALL MEET MUNICIPALITY REQUIREMENTS AND GUIDELINES, WHICH SHALL BE VERIFIED BY MUNICIPAL AUTHORITIES.
- ALL MATERIAL MUST MEET INDUSTRY STANDARDS AND THE LANDSCAPE ARCHITECT HAS THE RIGHT TO REFUSE ANY POOR MATERIAL OR WORKMANSHIP.
- LANDSCAPE ARCHITECT IS NOT RESPONSIBLE FOR UNSEEN SITE CONDITIONS.

- ALL PLANTINGS SHALL BE SPACED EQUAL DISTANT, BACKFILLED WITH AMENDED SOIL IN A HOLE TWICE THE ROOT BALL DIAMETER, WATERED, FERTILIZED, PRUNED AND HAVE ALL TAGS REMOVED.

 LAWN AND BED AREAS SHALL BE ROTO-TILLED AND CLUMPS OF SOIL, AGGREGATES AND DEBRIS RAKED OUT AND REMOVED FROM THE SITE.

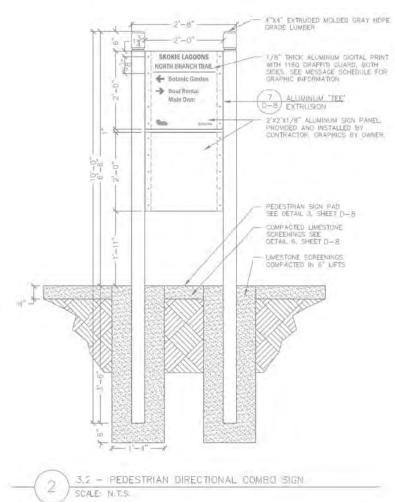
 ALL DISTURBED AREAS SHALL HAVE A MIN. OF 6" OF TOPSOIL PLACED AND THEN SEED, FERT. AND BLANKET INSTALLED.
- ALL BEDS SHALL BE EDGED, HAVE WEED PRE-EMERGENT APPLIED AT THE RECOMMENDED RATE, AND SHREDDED HARDWOOD MULCH SPREAD AT A MINIMUM OF 3" DEPTH.
- ALL DEBRIS SHALL BE REMOVED FROM THE SITE AND DISPOSED OF PROPERLY.

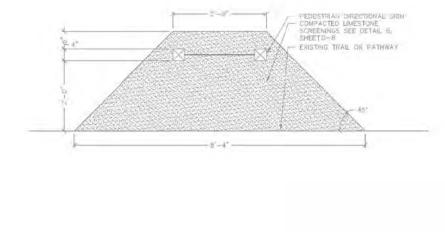
| I | USER NAME = doconnell | DESIGNED - | DOC | REVISED - |
|---|-----------------------|------------|-----------|-----------|
| | | DRAWN - | DOC | REVISED - |
| | PLOT SCALE = 1' | CHECKED - | LMF | REVISED - |
| | PLOT DATE = 7/25/2022 | DATE - | 7/25/2022 | REVISED - |

STATE OF ILLINOIS **DEPARTMENT OF TRANSPORTATION**

| NORTH BR | F.A.P. RTE | SECTION | | | |
|--------------|---------------|---------|--------|------|----------------|
| DRUDUSE | D WAYFINDI | NG DET | NII C | 0375 | 19-00135-00-BT |
| 1 1101 032 | | | | | |
| L CLIEFT O | r currer | CTA | TO CTA | | |

| F.A.P. RTE | SECTION | COUNTY | TOTAL SHEETS | SHEE' | |
|---------------|----------------|--------|-----------------|-------|------|
| 0375 | 19-00135-00-BT | COOK | 45 | 38 | |
| | • | | CONTRACT | NO. 6 | 1H81 |
| | ILLINOIS | FED A | ID PROJECT | | |





PEDESTRIAN SIGN PAD SCALE: N.T.S.

SCALE:

| П | USER NAME = doconnell | DESIGNED - | DOC | REVISED - | |
|----|-----------------------|------------|-----------|-----------|--|
| D. | | DRAWN - | DOC | REVISED - | |
| | PLOT SCALE = 1' | CHECKED - | LMF | REVISED - | |
| | PLOT DATE = 7/25/2022 | DATE - | 7/25/2022 | REVISED - | |

| NORTH BRANCH TRAIL CONNECTION PROPOSED WAYFINDING DETAILS | | | | | | F.A.P. RTE | SECTION | | | COUNTY | TOTAL SHEETS | SHEET NO. |
|---|-------|----|--------|------|---------|---------------|----------------|----------|---------|--------------------|-----------------|--------------|
| | | | | | | 0375 | 19-00135-00-BT | | | соок | 45 | 39 |
| | | | | | | | | | | CONTRACT NO. 61H81 | | |
| | SHEET | OF | SHEETS | STA. | TO STA. | | | ILLINOIS | FED, Al | ID PROJECT | | |